HERON PRESERVE AT TRADITION LOTS 254 & 255

BEING A REPLAT OF LOTS 254 AND 255, HERON PRESERVE AT TRADITION PHASE 2A, AS RECORDED IN PLAT BOOK 98, PAGE 32, OF THE PUBLIC RECORDS OF ST. LUCIE COUNTY, FLORIDA, LYING IN SECTION 22, TOWNSHIP 37 SOUTH, RANGE 39 EAST, CITY OF PORT ST. LUCIE, ST. LUCIE COUNTY, FLORIDA.

> THIS INSTRUMENT PREPARED BY RONNIE L. FURNISS

CAULFIELD and WHEELER, INC. SURVEYORS - ENGINEERS - PLANNERS 7900 GLADES ROAD, SUITE 100 BOCA RATON, FLORIDA 33434 - (561)392-1991 CERTIFICATE OF AUTHORIZATION NO. LB3591

LEGAL DESCRIPTION:

LOTS 254 AND 255, HERON PRESERVE AT TRADITION PHASE 2A, AS RECORDED IN PLAT BOOK 98, PAGE 32, OF THE PUBLIC RECORDS OF ST. LUCIE COUNTY, FLORIDA, LYING IN SECTION 22, TOWNSHIP 37 SOUTH, RANGE 39 EAST, CITY OF PORT ST. LUCIE, ST. LUCIE COUNTY, FLORIDA.

SAID LANDS LYING IN SECTION 22, TOWNSHIP 37 SOUTH, RANGE 39 EAST, CITY OF PORT ST. LUCIE, ST. LUCIE COUNTY, FLORIDA. CONTAINING 10,551 SQUARE FEET/0.242 ACRES MORE OR LESS.

CERTIFICATE OF OWNERSHIP:

STATE OF FLORIDA COUNTY OF ST. LUCIE

PULTE HOME COMPANY, LLC, A MICHIGAN LIMITED LIABILITY COMPANY OWNER OF THE LAND DESCRIBED AND PLATTED HEREON AS HERON PRESERVE AT TRADITION LOTS 254 & 255, BEING IN ST. LUCIE COUNTY, FLORIDA, HAVE CAUSED SAID LANDS TO BE SURVEYED AND PLATTED AS SHOWN HEREON AND HEREBY DEDICATES AS FOLLOWS:

CERTIFICATE OF OWNERSHIP:

IN WITNESS WHEREOF, THE ABOVE NAMED MICHIGAN LIMITED LIABILITY COMPANY HAS CAUSED THESE PRESENTS TO BE SIGNED BY ITS DIVISION VICE PRESIDENT, THIS______ DAY OF ______, 2022.

> PULTE HOME COMPANY, LLC, A MICHIGAN LIMITED LIABILITY COMPANY

WITNESS: ___ PRINT NAME

PATRICK GONZALEZ DIVISION VICE PRESIDENT

WITNESS: ____ PRINT NAME

ACKNOWLEDGEMENT:

STATE OF FLORIDA) COUNTY OF PALM BEACH)

THE FOREGOING INSTRUMENT WAS ACKNOWLEDGED BEFORE ME BY MEANS OF __ PHYSICAL PRESENCE OR __ ONLINE NOTARIZATION, THIS ______ DAY OF _____, 2022, BY PATRICK GONZALEZ, DIVISION VICE PRESIDENT, ON BEHALF OF THE PULTE HOME COMPANY, A MICHIGAN LIMITED LIABILITY COMPANY, WHO IS __ PERSONALLY KNOWN TO ME OR HAS PRODUCED _____ AS IDENTIFICATION.

WITNESS MY HAND AND OFFICIAL SEAL THIS _____ DAY OF _____, 2022.

(SEAL)

NOTARY PUBLIC PRINT NAME

MY COMMISSION EXPIRES: _____

COMMISSION NUMBER: _____

CLERK'S RECORDING CERTIFICATE:

STATE OF FLORIDA COUNTY OF ST. LUCIE

I, MICHELLE R. MILLER, CLERK OF THE CIRCUIT COURT OF ST. LUCIE COUNTY, FLORIDA, DO HEREBY CERTIFY THAT THIS PLAT HAS BEEN EXAMINED, AND THAT IT COMPLIES IN FORM WITH ALL THE REQUIREMENTS OF THE LAWS OF FLORIDA PERTAINING TO MAPS AND PLATS, AND THAT THIS PLAT HAS BEEN FILED FOR RECORD IN PLAT BOOK _____, PAGE(S) OF THE PUBLIC RECORDS OF ST. LUCIE COUNTY, FLORIDA, THIS ______, DAY OF ______, 2022.

MICHELLE R. MILLER CLERK OF THE CIRCUIT COURT ST. LUCIE COUNTY, FLORIDA



APPROVAL OF CITY:

STATE OF FLORIDA CITY OF PORT ST. LUCIE

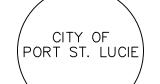
IT IS HEREBY CERTIFIED THAT THIS PLAT OF HERON PRESERVE AT TRADITION LOTS 254 & 255, HAS BEEN OFFICIALLY APPROVED, INCLUDING THE RELEASE OF ALL PRIOR DEDICATIONS (AS SHOWN ON THE PLAT OF PULTE AT TRADITION PHASE 1) APPLICABLE TO THE LANDS BEING PLATTED HEREIN AND ALL DEDICATIONS TO THE CITY HEREIN ARE ACCEPTED FOR RECORD BY THE CITY COUNCIL OF THE CITY OF PORT ST. LUCIE, FLORIDA, THIS ______ DAY OF

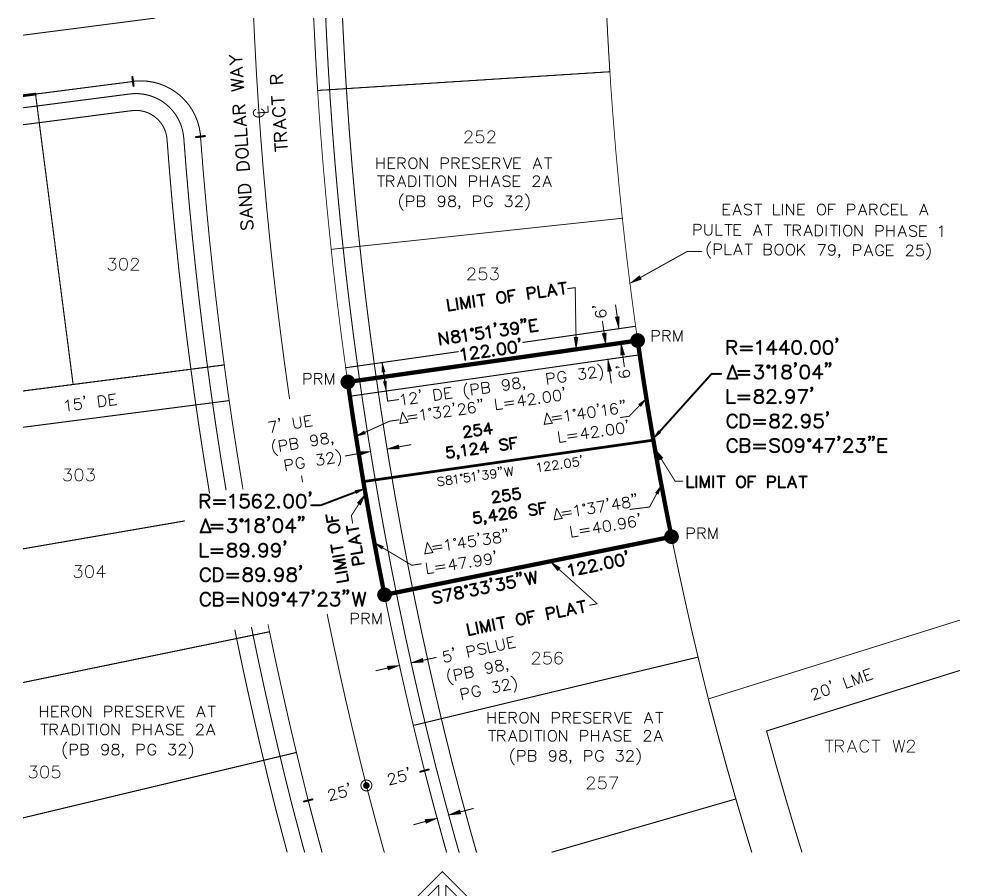
.____, 2022. ATTEST:

CITY OF PORT ST. LUCIE

SALLY WALSH, CITY CLERK

SHANNON M. MARTIN, MAYOR





GRAPHIC SCALE INTENDED DISPLAY SCALE 1 INCH = 40 FEET

LEGEND/ABBREVIATIONS

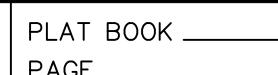
- CENTERLINE Δ - DELTA (CENTRAL ANGLE)
- CB CHORD BEARING
- CD CHORD DISTANCE DE - DRAINAGE EASEMENT
- L ARC LENGTH
- O.R.B. OFFICIAL RECORD BOOK PB - PLAT BOOK

R — RADIUS

PG - PAGE PSLUE - PRIVATE UTILITY EASEMENT

LB - LICENSED BUSINESS

- (NR) NON-RADIAL LINE (R) - DIRECTION OF RADIAL LINE
- UE PUBLIC UTILITY EASEMENT
- ●PRM PERMANENT REFERENCE MONUMENT SET 5/8" IRON ROD WITH CAP STAMPED "C&W PRM LB3591"
- DENOTES PERMANENT CONTROL POINT



CITY OF PORT ST. LUCIE PROJECT NO. P22-106

PSLUSD #5308B

SHEET 1 OF 1

TRADITION PARKWAY & GATLIN BOULEVARD NORTH LOCATION MAP E/W 3 BECKER ROAD

TITLE CERTIFICATION: STATE OF FLORIDA) COUNTY OF

THE UNDERSIGNED, STEVEN R. PARSON, A DULY LICENSED ATTORNEY IN THE STATE OF FLORIDA, DOES HEREBY CERTIFY THAT, AS OF THE _____ DAY OF ____ 2022, AT ____ AM:

- THE RECORD TITLE TO THE LAND AS DESCRIBED AND SHOWN HEREON IS IN THE NAME OF PULTE HOME COMPANY, LLC, A MICHIGAN LIMITED LIABILITY COMPANY, THE ENTITY EXECUTING THE DEDICATION.
- THERE ARE NO MORTGAGES OF RECORD ENCUMBERING THE LAND DESCRIBED HEREIN.
- PURSUANT TO FLORIDA STATUTES SECTION 197.192, ALL TAXES HAVE BEEN PAID THROUGH THE YEAR 2021.
- ALL ASSESSMENTS AND OTHER LIENS CURRENTLY DUE AND PAYABLE LEVIED BY ANY PRIVATE OR GOVERNMENTAL AGENCY AGAINST SAID LAND HAVE BEEN SATISFIED.
- THERE ARE ENCUMBRANCES OF RECORD BUT THOSE ENCUMBRANCES DO NOT PROHIBIT THE CREATION OF THE SUBDIVISION DEPICTED BY THIS PLAT.

DATED THIS ______ DAY OF _____, 2022

STEVEN R. PARSON, PARTNER FLORIDA BAR NO. 351903 SHUTTS & BOWEN LLP 525 OKEECHOBEE BLVD., SUITE 1100 WEST PALM BEACH, FL 33401

SURVEYOR'S NOTES:

1) BEARINGS SHOWN HEREON ARE RELATIVE TO A RECORD PLAT BEARING OF N.81°51'39"E. ALONG THE NORTH LINE OF LOT 54. HERON PRESERVE AT TRADITION PHASE 2A,, AS RECORDED IN PLAT BOOK 98, PAGE 32 OF THE PUBLIC RECORDS OF ST. LUCIE COUNTY, FLORIDA.

2) ALL LINES INTERSECTING CIRCULAR CURVES ARE RADIAL UNLESS NOTED. (NR) DENOTES NON-RADIAL.

3) NOTE: THIS PLAT HAS BEEN REVIEWED FOR CONFORMITY TO CHAPTER 177, PART 1 FLORIDA STATUTES BY A PROFESSIONAL SURVEYOR AND MAPPER EMPLOYED BY OR UNDER CONTRACT WITH THE CITY OF PORT ST. LUCIE.

4) "NOTICE" THIS PLAT, AS RECORDED IN ITS GRAPHIC FORM, IS THE OFFICIAL DEPICTION OF THE SUBDIVIDED LANDS DESCRIBED HEREIN AND WILL IN NO CIRCUMSTANCES BE SUPPLANTED IN AUTHORITY BY ANY OTHER GRAPHIC OR DIGITAL FORM OF THE PLAT. THERE MAY BE ADDITIONAL RESTRICTIONS THAT ARE NOT RECORDED ON THIS PLAT THAT MAY BE FOUND IN THE PUBLIC RECORDS OF ST. LUCIE COUNTY.

SURVEYOR'S CERTIFICATE:

STATE OF FLORIDA COUNTY OF ST. LUCIE

> THIS IS TO CERTIFY THAT THE PLAT AS SHOWN HEREON IS A TRUE AND CORRECT REPRESENTATION OF A SURVEY MADE UNDER MY RESPONSIBLE DIQECTION AND SUPERVISION AND THAT SAID SURVEY IS ACCURATE TO THE BEST OF MY KNOWLEDGE AND BELIEF AND THAT PERMANENT REFERENCE MONUMENTS (P.R.M.'S) HAVE BEEN SET AND THAT PERMANENT CONTROL POINTS (P.C.P.'S) AND LOT CORNERS WILL BE SET UNDER THE GUARANTEES POSTED WITH THE CITY COUNCIL OF PORT ST. LUCIE FOR THE REQUIRED IMPROVEMENTS, AND FURTHER, THAT THE SURVEY DATA COMPLIES WITH ALL OF THE REQUIREMENTS OF CHAPTER 177, FLORIDA STATUTES, AS AMENDED, AND IN ACCORDANCE WITH THE SURVEYING STANDARDS CONTAINED WITHIN CHAPTER 5J-17, FLORIDA ADMINISTRATIVE CODE, SET FORTH BY THE FLORIDA BOARD OF SURVEYORS AND MAPPERS PURSUANT TO SECTION 472.027, FLORIDA STATUTES, AND ORDINANCES OF THE CITY OF PORT ST. LUCIE, FLORIDA. THIS _____ DAY OF ___

RONNIE L. FURNISS PROFESSIONAL SURVEYOR AND MAPPER FLORIDA REGISTRATION NO. 6272

PREPARED IN THE OFFICE OF: CAULFIELD & WHEELER, INC. 7900 GLADES ROAD SUITE 100 BOCA RATON, FLORIDA 33434 CERTIFICATION NO. LB 3591

